

Notice to Mariners Vessels & General Safety Advice

Scottish Hydro Electric Power Distribution (SHEPD)

ED2 Campaign 2 & 3 Subsea Inspections

Date of Issue: 11th October 2024

PROJECT OVERVIEW

Please be advised that Aspect Land & Hydrographic Surveys Ltd (on behalf of SHEPD) will be undertaking subsea inspections of several cables across the West Highlands and Argyll marine areas. Please refer to Figure 1 - Figure 8 that highlights each cable location.

Given the different conditions and water depths anticipated at each site, a range of vessels will be available for the project, detailed overleaf.

The inspection works will be centred on a 50m cable corridor, defined by the start and end coordinates listed in Table 1.

| Circuit ID | Cable Name | Start Point | | End Point | |
|------------|----------------------------|---------------|--------------|---------------|--------------|
| | | Latitude | Longitude | Latitude | Longitude |
| | | [WGS 84] | [WGS 84] | [WGS 84] | [WGS 84] |
| SHEPD_56 | Skye - Raasay | 57° 20.267′ N | 6° 6.200′ W | 57° 20.150′ N | 6° 3.983′ W |
| SHEPD_83 | Kyle - Skye South (2) | 57° 16.850′ N | 5° 42.050′ W | 56° 16.167′ N | 5° 42.783′ W |
| SHEPD_104 | Lochalsh (Glenelg) | 57° 16.533′ N | 5° 34.717′ W | 57° 15.383′ N | 5° 35.217′ W |
| SHEPD_111 | Kerrera - Mull 2 | 56° 24.450′ N | 5° 32.667′ W | 56° 25.850′ N | 5° 39.383′ W |
| SHEPD_109 | Kerrera - Mull Replacement | 56° 23.700′ N | 5° 33.883′ W | 56° 26.100′ N | 5° 38.933′ W |
| SHEPD_76 | Mainland - Kerrera | 56° 23.433′ N | 5° 30.917′ W | 56° 23.600′ N | 5° 31.583′ W |
| SHEPD_110 | Mainland - Kerrera 2 | 56° 23.617′ N | 5° 30.750′ W | 56° 23.117′ N | 5° 32.617′ W |
| SHEPD_101 | Eilean Righ | 56° 10.067′ N | 5° 30.650′ W | 56° 9.850′ N | 5° 31.883′ W |

TABLE 1 - CABLE LOCATIONS & COORDINATES

Start dates and anticipated durations listed against each individual location overleaf.

LOCATION DETAILS

Cable location and indicative survey corridors are noted below for information. Equipment calibration operations may take place out with the defined corridor and these areas will be chosen so as not to interfere with fishing / marine traffic activity.

Notice to Mariners
A9212_PL014_NTM3_01 Date: 11/10/24



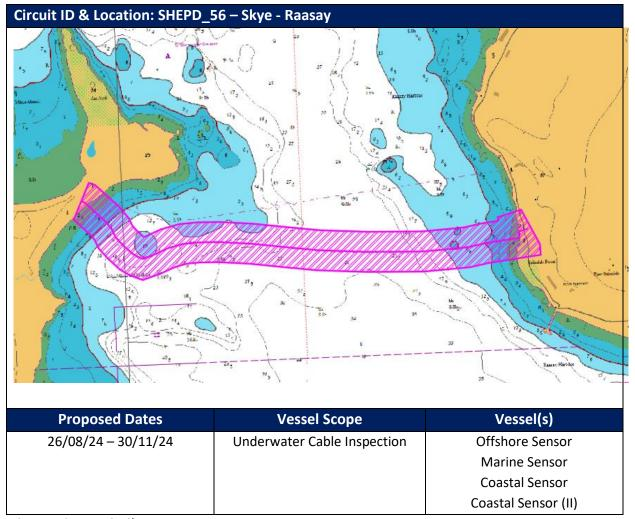


FIGURE 1 – SHEPD_56 – Skye - Raasay



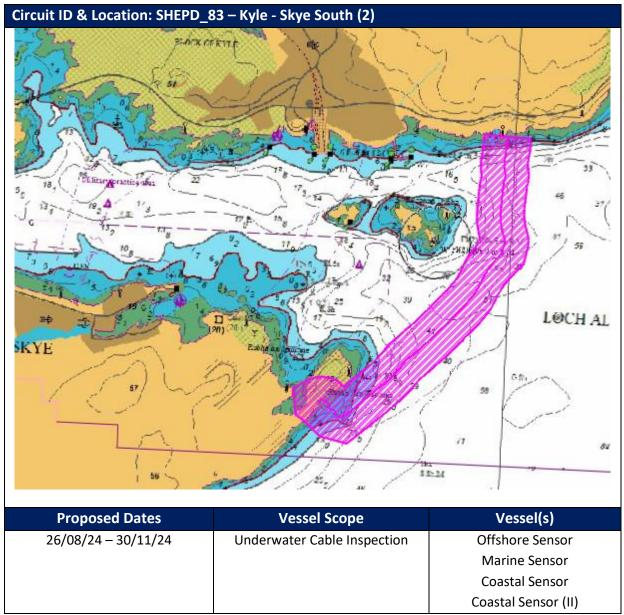


FIGURE 2 – SHEPD_83 – Kyle - Skye South (2)



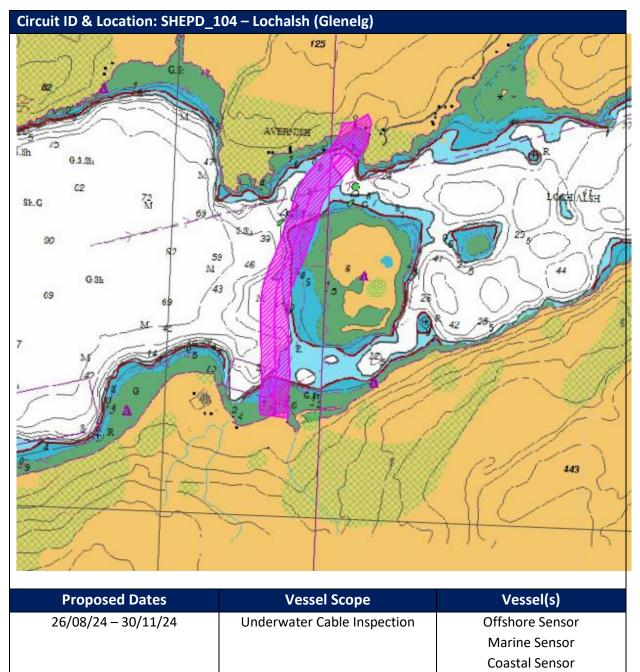


FIGURE 3 – SHEPD_104 – Lochalsh (Glenelg)

Coastal Sensor (II)



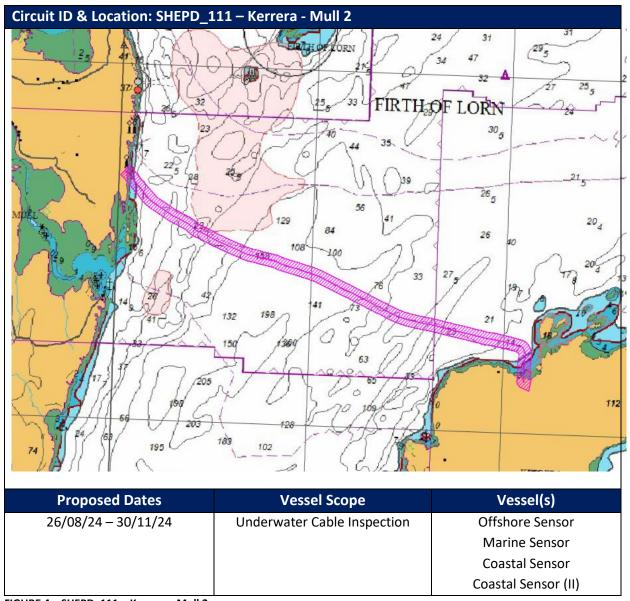


FIGURE 4 – SHEPD_111 – Kerrera - Mull 2



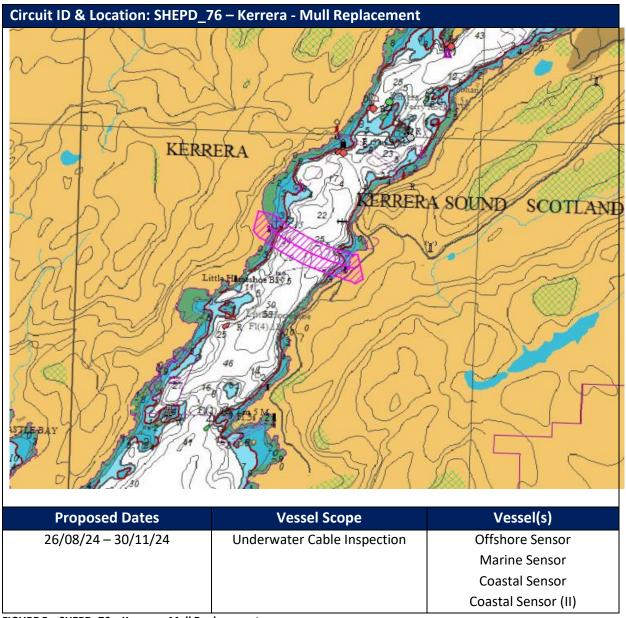


FIGURE 5 – SHEPD_76 – Kerrera - Mull Replacement



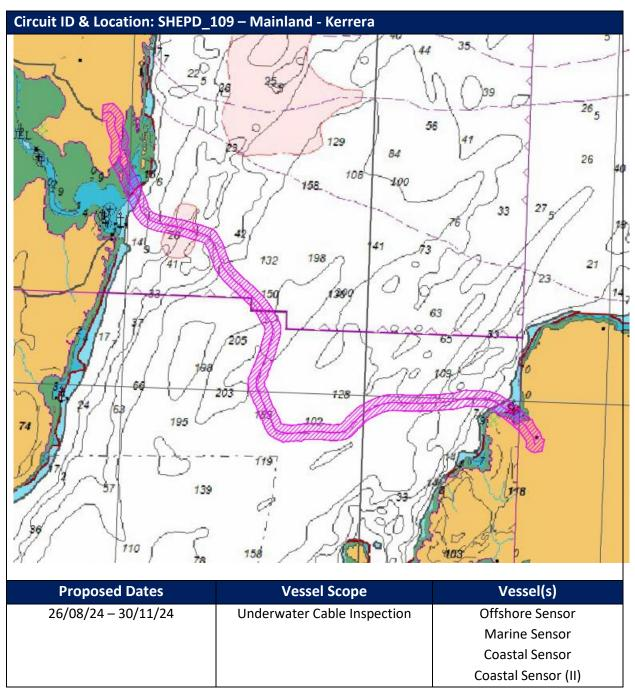


FIGURE 6 – SHEPD_109 – Mainland - Kerrera



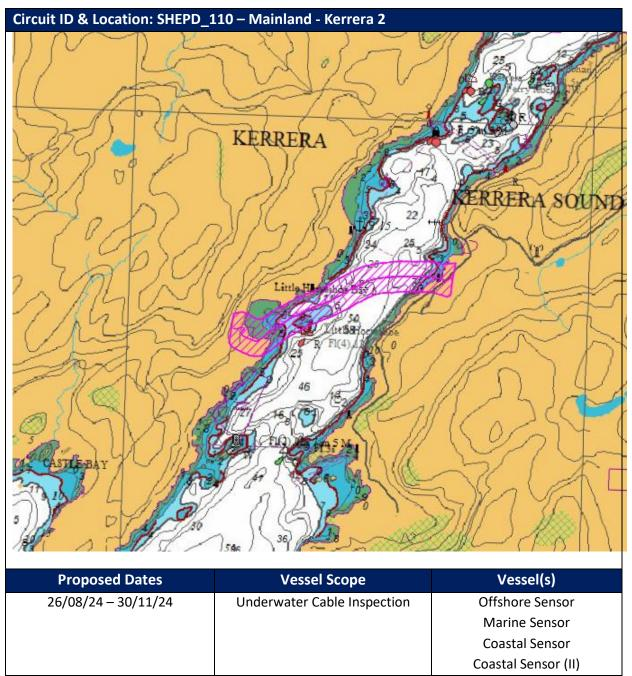


FIGURE 7 – SHEPD_110 – Mainland - Kerrera 2



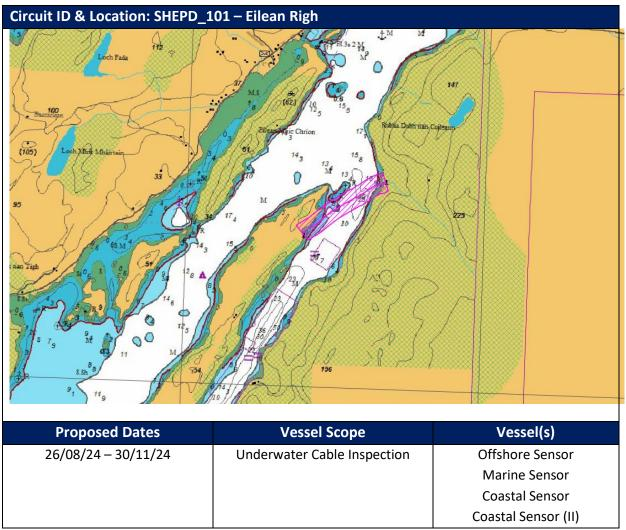


FIGURE 8 - SHEPD_101 - Eilean Righ

VESSEL DETAILS

The vessels conducting these works will be restricted in their ability to manoeuvre and will display the appropriate lights and shapes.

Other vessels are requested to pass at a safe speed and provide a minimum clearance of 500m (COLREGS Rule 16 & 18) during marine operations.

All vessels will monitor VHF Channel 16 throughout survey operations. Mobile contacts for the vessels are listed at the end of this NtM.



Vessel Photo



Vessel Description

Offshore Sensor

LOA: 22m Beam: 8m Draft: 1.85m Call Sign: MEGQ8 MMSI No: 232019172

VHF: 16

Vessel Photo Washington Marine Serson SURVEY

Vessel Description

Marine Sensor

LOA: 6.9m Beam: 2.5m Draft: 0.3m Call Sign: MLLR2

MMSI No: 235033255

VIIVISI ING. 233

VHF: 16



Vessel Description

Coastal Sensor

LOA: 6.1m Beam: 2m Draft: 0.3m

Call Sign: 2BRB2

MMSI No: 235068593

VHF: 16





Vessel Description

Coastal Sensor II

LOA: 6.5m Beam: 2m Draft: 0.3m

Call Sign: MAMM2 MMSI No: 232005897

VHF: 16

CONTACT DETAILS

Vessel management contact details are given in the table below.

| Name & Designation | Organisation | Contact Number | Email |
|--------------------|---------------|-----------------------|-------------------------------|
| Stephen Scott | Aspect Land & | 01294 313 399 | sscott@aspectsurveys.com |
| Project Manager | Hydrographic | 07809 440 581 | |
| | Surveys | | |
| Andrew McCormick | Aspect Land & | 01294 313 399 | amccormick@aspectsurveys.com |
| Fleet Manager | Hydrographic | 07796 171 320 | |
| | Surveys | | |
| Scott Norman | Aspect Land & | 01294 313 399 | snorman@aspectsurveys.com |
| HSEQ Manager | Hydrographic | 07516 801 268 | |
| | Surveys | | |
| Craig Stephenson | Aspect Land & | 01294 313 399 | cstephenson@aspectsurveys.com |
| Technical Manager | Hydrographic | 07780 977 568 | |
| | Surveys | | |
| General Office | Aspect Land & | 01294 313 399 | mail@aspectsurveys.com |
| | Hydrographic | | |
| | Surveys | | |

FISHING LIAISON OFFICERS (FLOs)

Fishing liaison for the survey operations will be co-ordinated by Brown and May Marine (BMM). For any commercial fishery queries please contact the Company Fishing Liaison Officer (CFLO) Alex Winrow-Giffin (07760 160039 / alex@brownmay.com).

The vessel master will issue regular broadcasts whilst survey works are ongoing to ensure minimal disruption and that vessels maintain an appropriate and safe distance.

The local Fishing Industries Representative (FIR) is George White who can be contacted via 07761 873 965, georgewhite0@gmail.com and will also be in place to liaise with the vessels

A9212_PL014_NTM3_01 Date: 11/10/24



and fishing operations in the area.

DISTRIBUTION LIST

The Distribution List of the Notice to Mariners is as per the stakeholder list in the SHEPD Fisheries Liaison and Management Action Plan (FLMAP).